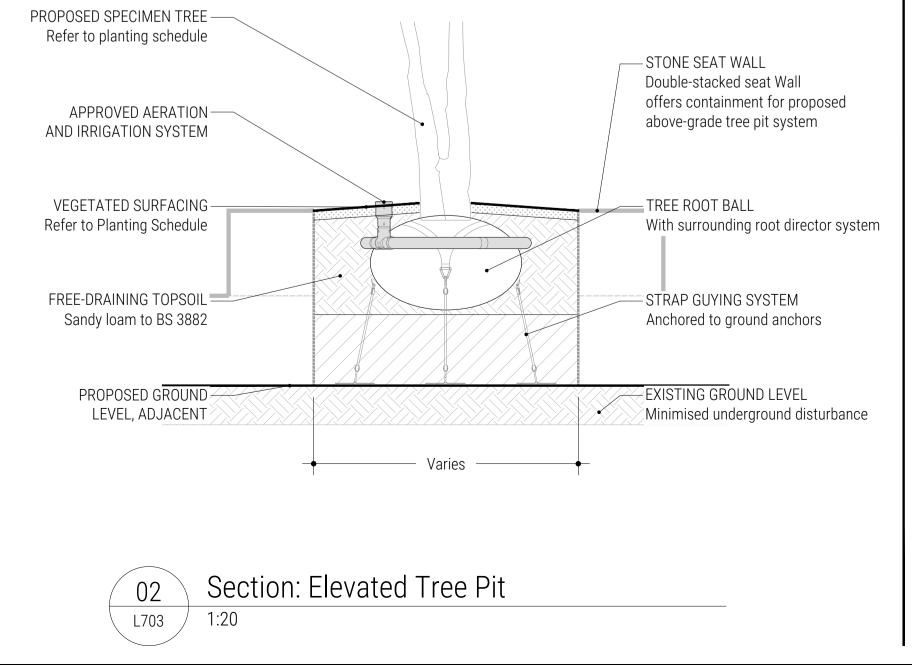
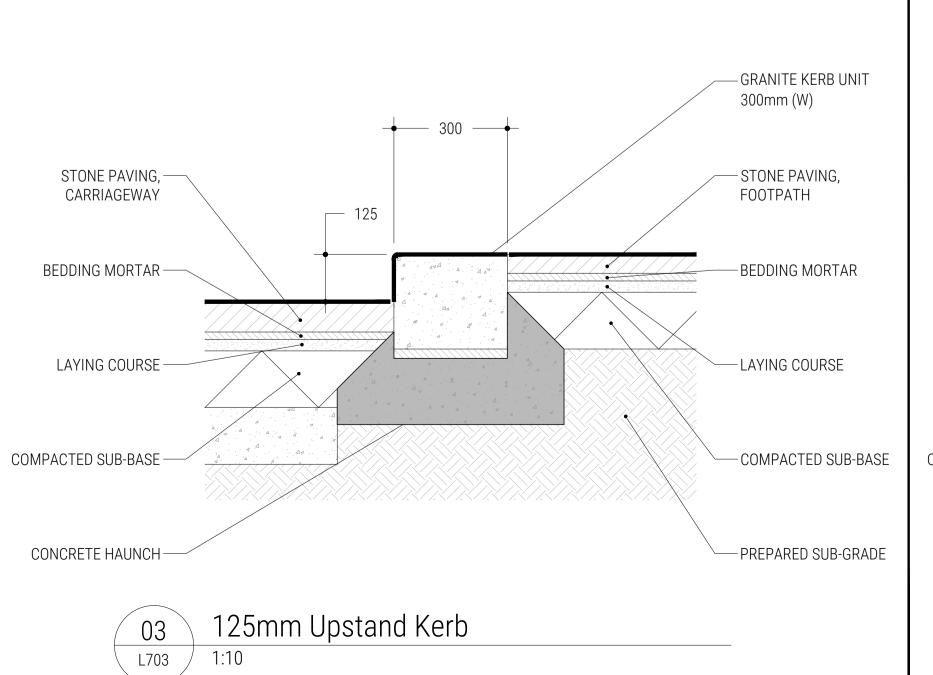
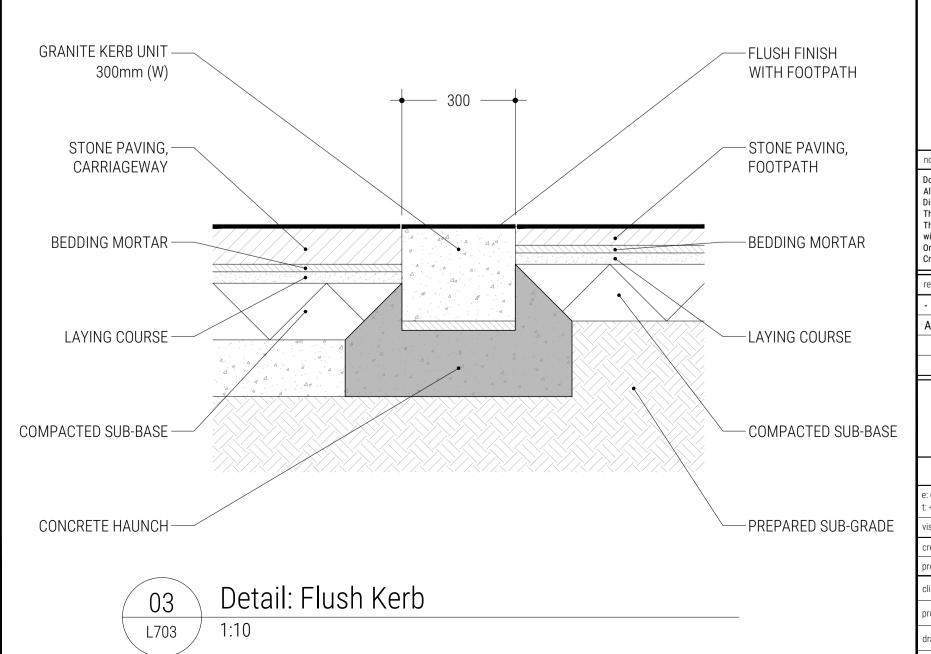


O1 Section: Wesley Square
1:50







Do not scale from drawing, use figured dimensions only.

All dimensions are to be checked on site by contractor prior to commencement of all work.
Discrepancies should be reported immediately.

This drawing is to be read in conjunction with all other TPHC drawings and specification.

This drawing is the copyright of the Landscape Architect and must not be reproduced or used without permission.

Ordnance information base information shown is reproduced from Ordnance Survey material ©
Crown copyright 2018 Licence Number 100034836.

	revision	description	date	autho <b>r</b>
		DRAFT PACKAGE FOR COORDINATION	03/06/2022	BD
	Α	DRAFT PACKAGE FOR FINAL REVIEW	13/06/2022	BD

## the paul hogarth company

LANDSCAPE ARCHITECTURE / URBAN DESIGN / PLANNING

t: +44 (0)131 331 4811 t: +44 (0)28 9073 6690 t: +353 (0)1 897 0272

visit us at www.paulhogarth.com / find us on: facebook / twitter / instagram / linkedii

created 15/04/2022 drawn BD checked AM scale @ A1 Varies

project code 1431 drawing number L703 revision A

lient TIPPERARY COUNTY COUNCIL

project PUBLIC REALM ENHANCEMENT WORKS, CASHEL

drawing SITE SECTION & DETAILS: WESLEY SQUARE
status PLANNING